Prepared by:.

Name: Christina Bilenki, Esq

Address:14 SE 4th Street, Suite 36 City, State, Zip: Boca Raton, FL 33432

Return to: City Clerk, City of Coconut Creek 4800 West Copans Road Coconut Creek, FL 33063

Property appraiser's PIN(s): 4742 32 11 0010

UTILITY EASEMENT

(Water, Wastewater, and General Utilities) (From a corporation)

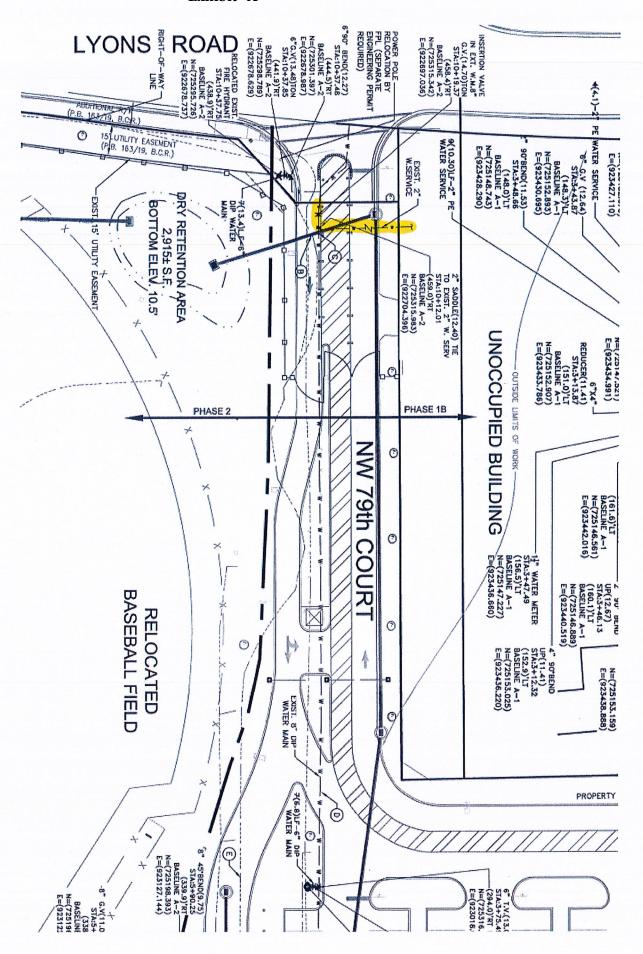
WITNESSETH: That, for and in consideration of the sum of TEN DOLLARS (\$10.00), and other good and valuable consideration, the receipt and sufficiency of which is hereby acknowledged, the Grantor hereby grants unto the Grantee, its successors and assigns, forever, a perpetual utility easement for water, wastewater, purposes and for any other utility purposes that the Grantee may deem necessary, granting unto said Grantee full and free right and authority to install, construct, operate, maintain, repair, replace and reconstruct said utilities as Grantee may deem necessary over, across, through, in and under that certain parcel of land described as:

SEE LEGAL DESCRITION AND SKETCH ATTACHED AS EXHIBIT "A"

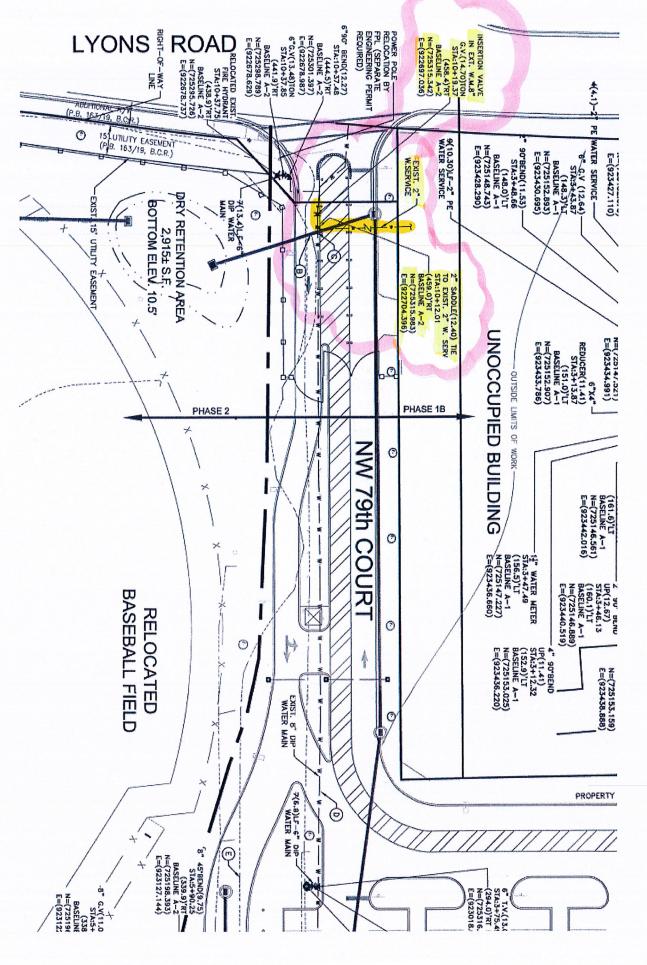
situate, lying and being in Broward County, Florida upon refund of the maintenance bond amount by Grantee to Grantor as provided in Exhibit "A" attached hereto.

GRANTOR:

	(Name of granting corporation)
	a <u>Delaware limited liability company</u> (Here insert state of incorporation)
	By: North Broward Preparatory School, LLC by: John Lehman Managing Director
Witness:	Witness:
Maryann Holck	
Mary ann Holck MARYAWN HOLCK (Print/type/stamp name of witness.)	Alexandra Winandi (Print/type/stamp name of witness.)
STATE OF FLORIDA	
COUNTY OF BROWA RD	
Cct., 2017 by John Lehman, as Mana LLC (name and title), for BMOC-MIA (state or place of incorporation) corporations/have produced type of II	at was acknowledged before me thisday of aging Director of North Broward Preparatory School, (FL) LLC (name of grantor corporation), a Delaware tion. He/she/they is/are personally known to me or (type of ID) and D), respectively, as identification. Notary Public-State of
SEVIL DALTON Commission # GG 127106 Expires July 23, 2021 Bonded Thru Budget Notary Services	(Print/type/stamp name of Notary Public)
	My commission expires: July 23, 2021
(N.P. Seal)	My commission number is: <u>46</u> 127106.
	(2/2)



NORTH BROWARD PREPARATORY SCHOOL ATHLETIC & WELLNESS CENTER EXHIBIT A



NORTH BROWARD PREPARATORY SCHOOL ATHLETIC & WELLNESS CENTER EXHIBIT A

SKETCH & DESCRIPTION WATER EASEMENT

A PORTION OF PARCEL 'A' (P.B. 183, PG. 103, B.C.R.) CITY OF COCONUT CREEK

LAND DESCRIPTION:

A portion of Parcel 'A', NORTH BROWARD SCHOOL REPLAT, as recorded in Plat Book 183, Page 103 (Instrument #114528147), of the Public Records of Broward County, Florida; being described as follows:

A 12.00 foot strip of land being 6.00 feet on each side of the following described centerline:

Commence at the most northwesterly north corner of said Parcel 'A'; thence N89'34'58"E along the northerly line of said Parcel 'A', 14.34 feet to the Point Of Beginning of said centerline; thence S01°54'27"W. 43.53 feet to the Point Of Termination of said centerline.

Sidelines of said description will extend or shorten to form a continuous strip of land.

Said lands lying in the City of Coconut Creek, Broward County, Florida.

SURVEYOR'S NOTES:

- Reproductions of this Sketch are not valid without the signature and the original raised seal of a Florida Licensed Surveyor and Mapper. Additions or deletions to this sketch by other than the signing party is prohibited without written consent of the signing party.
- 2. No Title Opinion or Abstract to the subject property has been provided. It is possible that there are Deeds, Easements, or other instruments (recorded or unrecorded) which may affect the subject property. No search of the Public Records has been made by the Surveyor.
- The land description shown hereon was prepared by the Surveyor.
- 4. Bearings shown hereon are relative to said plat, based on the northerly line of Parcel 'A' having a bearing of N89'34'58"E.
- 5. Data shown hereon was compiled from instrument(s) of record and does not constitute a boundary
- 6. Abbreviation Legend: B.C.R. = Broward County Records; F.B. = Field Book; L.B. = Licensed Business; P.B. = Plat Book; P.B.C.R. = Palm Beach County Records; PG. = Page; P.L.S. = Professional Land Surveyor; P.O.B. = Point of Beginning; P.O.C. = Point of Commencement; P.O.T. = Point of Termination.

CERTIFICATION:

I HEREBY CERTIFY that the attached Sketch and Description of the hereon described property is true and correct to the best of my knowledge and belief as prepared under my direction. I FURTHER CERTIFY that this Sketch and Description meets the Standards of Practice set forth in Chapter 5J-17.050 through 5J-17.052, Florida Administrative Code, pursuant to Section 472.027, Florida Statutes.

Date: 10/13/17

NOT VALID WITHOUT SHEETS 1 AND 2

DAVID ERIC BREAUX, Jr, P.L.S. Florida Registration No. 5957 AVIROM & ASSOCIATES, INC.

L.B. No. 3300

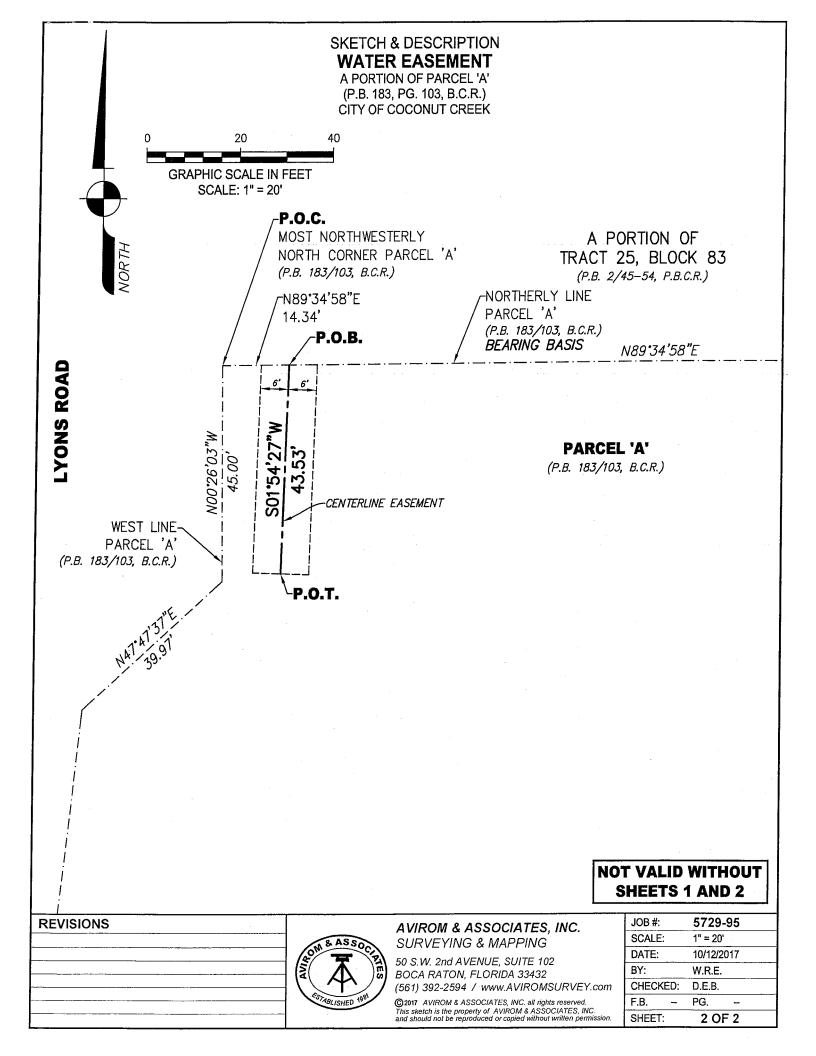
REVISIONS

AVIROM & ASSOCIATES, INC. SURVEYING & MAPPING

50 S.W. 2nd AVENUE, SUITE 102 BOCA RATON, FLORIDA 33432 (561) 392-2594 / www.AVIROMSURVEY.com

© 2017 AVIROM & ASSOCIATES, INC. all rights reserved. This sketch is the property of AVIROM & ASSOCIATES, INC. and should not be reproduced or copied without written permission.

JOB #:	5729-95
SCALE:	-
DATE:	10/12/2017
BY:	W.R.E.
CHECKED:	D.E.B.
F.B	PG
SHEET:	1 OF 2



SKETCH & DESCRIPTION WATER EASEMENT

A PORTION OF PARCEL 'A' (P.B. 183, PG. 103, B.C.R.) CITY OF COCONUT CREEK

LAND DESCRIPTION:

A portion of Parcel 'A', NORTH BROWARD SCHOOL REPLAT, as recorded in Plat Book 183, Page 103 (Instrument #114528147), of the Public Records of Broward County, Florida; being described as follows:

A 12.00 foot strip of land being 6.00 feet on each side of the following described centerline:

Commence at the most northwesterly north corner of said Parcel 'A'; thence N89'34'58"E along the northerly line of said Parcel 'A', 14.34 feet to the Point Of Beginning of said centerline; thence S01'54'27"W. 43.53 feet to the Point Of Termination of said centerline.

Sidelines of said description will extend or shorten to form a continuous strip of land.

Said lands lying in the City of Coconut Creek, Broward County, Florida.

SURVEYOR'S NOTES:

- Reproductions of this Sketch are not valid without the signature and the original raised seal of a Florida Licensed Surveyor and Mapper. Additions or deletions to this sketch by other than the signing party is prohibited without written consent of the signing party.
- 2. No Title Opinion or Abstract to the subject property has been provided. It is possible that there are Deeds, Easements, or other instruments (recorded or unrecorded) which may affect the subject property. No search of the Public Records has been made by the Surveyor.
- The land description shown hereon was prepared by the Surveyor.
- 4. Bearings shown hereon are relative to said plat, based on the northerly line of Parcel 'A' having a bearing of N89'34'58"E.
- Data shown hereon was compiled from instrument(s) of record and does not constitute a boundary
- 6. Abbreviation Legend: B.C.R. = Broward County Records; F.B. = Field Book; L.B. = Licensed Business; P.B. = Plat Book; P.B.C.R. = Palm Beach County Records; PG. = Page; P.L.S. = Professional Land Surveyor; P.O.B. = Point of Beginning; P.O.C. = Point of Commencement; P.O.T. = Point of Termination.

CERTIFICATION:

I HEREBY CERTIFY that the attached Sketch and Description of the hereon described property is true and correct to the best of my knowledge and belief as prepared under my direction. I FURTHER CERTIFY that this Sketch and Description meets the Standards of Practice set forth in Chapter 5J—17.050 through 5J-17.052, Florida Administrative Code, pursuant to Section 472.027, Florida Statutes.

Date: 10/13/17

NOT VALID WITHOUT SHEETS 1 AND 2

DAVID ERIC BREAUX, Jr. P.L.S. Florida Registration No. 5957 AVIROM & ASSOCIATES, INC.

L.B. No. 3300

REVISIONS

AVIROM & ASSOCIATES, INC. SURVEYING & MAPPING

50 S.W. 2nd AVENUE, SUITE 102 BOCA RATON, FLORIDA 33432 (561) 392-2594 / www.AVIROMSURVEY.com

©2017 AVIROM & ASSOCIATES, INC. all rights reserved. This sketch is the property of AVIROM & ASSOCIATES, INC. and should not be reproduced or copied without written permission

JOB#:	5729-95
SCALE:	-
DATE:	10/12/2017
BY:	W.R.E.
CHECKED:	D.E.B.
F.B	PG
SHEET:	1 OF 2
	SCALE: DATE: BY: CHECKED: F.B

